

Document 2004 4657

Book 2004 Page 4657 Type 06 43 Pages 1 Date 10/01/2004 Time 11:09 AM

Rec Amt \$.00

COMPUTER 1/ RECORDED. COMPARED.

MICHELLE "MICK!" UTSLER, COUNTY RECORDER MADISON IOWA

Prepared By: Michael James Hockett, Madison County Engineer's Office, 1105 E. Court Ave., Winterset, la. 50273, Tel. (515) 462-1136

UNITED STATES PUBLIC LAND SURVEY CORNER CERTIFICATE OF

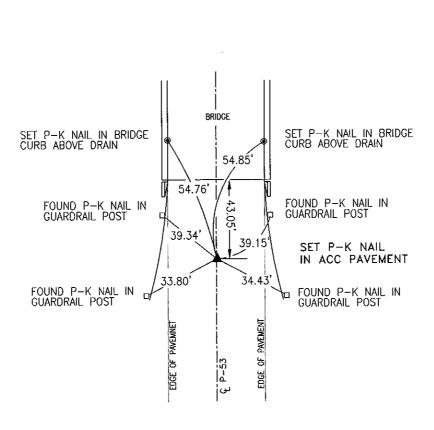
Land Survey Monuments situa	ed in Section16		<u>77 N</u> , Range
, of t	e Fifth Principal Meridian,	<u> Madison</u>	County,lowa.
Previously recorded in Bool	1, Page 214, & Book 2, Page 185	in County	Recorder's Office.
•	(book, page, document number,etc.)		


(Show reason for preparing this certificate, the evidence and detailed procedures used in establishing the corner positions and monumentation found or placed.)

Previous monument disturbed during reconstruction of bridge deck. Monument Description and Remarks: Set P-K nail in ACC Pavement in roadway. Established the corner position by using previous ties and ties established during construction. The tie information was gathered during the reconstruction of the Madison County bridge deck project 1B-300-250.

PLAN VIEW


(Show a minimum of three reference ties to durable physical objects, relevant monuments and physical conditions that will enable recovery of the corner.)





SE. COR., NE. 1/4, SEC. 16

NOTE: ALL TIES TO "X" NAILS UNLESS NOTED



I hereby certify that this land surveying document was prepared and the related survey work was performed by me or under my direct personal supervision and that I am a duly Licensed Land Surveyor under the laws of the State of lowa.

Signed Date 10-1-04

Michael James Hackett

lowa license number 14672. My license renewal date is 12/31/2004. Pages covered by this seal: 1.

PROJ. # 18-300-250 TIE3-04